

Cottonwood. Jackson, Martin & Murray Counties, Minnesota

FREE Resident Guide

www.LincolnMarketing.us 🚮 📘





A place to bring families together and build memories to last a lifetime.



- Villas
- Single-family Homes
- Future Single-family Homes



- On Loon Lake's eastern shore near Loon Lake Golf Course off County Highway 17
- Near Iowa Great Lakes area
- Waterfront land dedicated to common area with access to boat ramp, boardwalk, future dubhouse and swimming
- Size of Loon Lake over 700 acres
- · Environmentally sensitive to the area
- Resort community
- Scenic waterfront Lots
- · Generous footage on the lakefront

- nearby wetlands
- · Ice fishing, snowmobiling in
- . Boating and sailing away from the traffic of the big lakes
- · Relax in your own peaceful sanctuary
- . Enjoy watching the colors of the sunset over the lake from your own deck
- · Lake stocked with Northern Pike and Walleve

Future Offerings: • Lakeshore acreages • Lakeview acreages

Lakeview lots for villa homes
 Lakeview lots for twin homes



#### For further information contact:

**Project Owners** rlis and Evelyn Lucht Cell: 507-841-0414 Res.: 507-847-3248 E-mail: allucht@ilechsi.com or emlucht@ilechsi.com

**Project Manager** August Scheppmann Cell: 712-330-5315 Office: 712-338-4201 E-mail: augyscheppmann@gmail.com

## Shop • Dine • Play • Stay









# LOCALLY

...and support the community you live in!

the community







### HERITAGE ACRES

#### schedule of events for 2014

Heritage Acres is open from April 1st through October 31st by appointment only unless there is an event going on.

- Saturday June 14th Interlaken Heritage Days 1:00 4:00 pm
   Free admission. All of the buildings will be open and free ice cream cones will be given out to everyone.
- Friday, July 4th Annual Music Festival Noon 5:00 pm Prairieville Building
  The main band for the afternoon is Barefoot Becky and The Ivanhoe Dutchmen and they play a variety of
  music from old time, country & some 50's & 60's, plus two other local groups will perform. Visit our main
  street in the building with lots of antique displays. Food and beverages will be available. There is an admission
  charge for this event.
- Sunday, August 10th Threshing Day & Antique Tractor Display 1:00 pm
   The threshing will take you back in time to the days of steam threshing. There will be a food stand available and buildings will be open. Admission is free.
- · Sunday, October 19th Annual Fall Festival

Ecumenical chapel service 10:00 am in the heritage Acres Chapel. Soup and sandwich Dinner 11:00 am - 1:00 pm in the Prairieville Building. There will be a charge for the dinner. All other activities are free.

During the Fall Festival there will be many antique equipment demonstrations. See the one and two row pickers at work or try picking corn by hand. Other items of interest include a corn sheller, combining beans and plowing with horses. There will be baking in the house and pressing apples for free samples of apple juice and a fresh baked cookie. There is no charge to watch these activities.

#### **All Buildings Are Handicap Accessible**

#### Heritage Acres Contacts

Jerry Simon • 507-238-4645 Norma Brolsma • 507-764-3531

We are open for tours by appointment. The chapel can be rented for weddings. The Prairieville Building can be rented for reunions. No alcohol allowed. Pets are allowed on the grounds, but not in the buildings.

### www.heritageacresmn.org







## Table of Contents

2	Local Area Events		
4	Residential Services		
5	<b>Cottonwood County History</b>		
6	<b>Cottonwood County Communities</b>		
7	<b>Martin County History</b>		
8	<b>Martin County Communities</b>		
9	Murray County History		
10	<b>Murray County Communities</b>		
11	Jackson County History		
12	Jackson County Communities		
14-15	Parks & Recreation		
16	Local Area Attractions		
17 & 20	DNR License Centers		
24	Minnesota Hunting Seasons		
30-33	Snowmobile Trails		
35	Minnesota Fishing Seasons		

THIS FREE PUBLICATION IS MADE POSSIBLE BY THE ADVERTISERS AND OTHER LOCAL AGENCIES AND MAY NOT BE REPRODUCED. PLEASE SUPPORT THE LOCAL ADVERTISERS IN THIS PUBLICATION. COMMENTS AND/OR SUGGESTIONS MAY BE DIRECTED TO: INFO@LINCOLNMARKETING.US



### OURNEY TO THE PAST AT HERITAGE ACRES:

## You name it, we've got it all!

Today, we are far removed from the pioneering farmers who shaped this country. From a nation of family farms, America's advances in machinery, pesticides, irrigation techniques, and other areas have made farms fewer, larger-scale, and a lot less personal. Agricultural interpretive centers like Heritage Acres in Fairmont bring the rural past to life for modern families to experience and appreciate. According to Lola Talledge, a Heritage Acres associate, "Small farming is all gone — now it's all big farming. So kids today have no idea where milk comes from, how we did things long ago, or how hard their grandparents and great-grandparents worked. These things don't come from a tin can or the freezer.

What kinds of old-time attractions can you find at Heritage Acres? Talledge says, "You name it, we've got it," and that seems to really be the case! The 1940's-style town they've created includes farm buildings, a chapel, a school house, a Heritage House filled with antique furnishings, a train depot, multiple vintage vehicles, and a full old-fashioned Main Street. Many of the historic buildings and vehicles were transferred to Heritage Acres from other locations, but the barn is original to the site, and the majority of what you will see there is genuinely from another time.

Here, people can learn how stuff grows and how it's harvested."

The Prairieville Mall houses a full replica of a 1940's style main street, where you can tour a bank, barber shop, post office, dentist's office, fix-it shop, livery stable, general store, restaurant, and more! Beyond the mall, tour buildings that have faded from modern-day life, like a log cabin, blacksmith, chicken coop, barn, and granary. Learn about milking cows, threshing wheat, operating tractors and trains, and other common labors of the past. If you come with children, be sure to take them to the grain elevator, chicken coop, trains and tractors, and old school house — they'll have so much fun they won't even realize they're learning lessons in history!

In addition to working hard to maintain their farm and 1940's village, Heritage Acres hosts city-wide gardens with 150 plots. Jerry Simon, Heritage Acres president, does garden work almost every day, and donates a lot of the produce to food shelves and Harvest for Kids.

Don't pass up this opportunity to journey through the past! For added fun, visit on June 8th during Interlaken Heritage Days for free ice cream and other special events, the Annual Music Festival to hear old-time and country music, including tunes from the 50's and 60's, the Fourth of July to enjoy an old-fashioned apple pie and ice cream treat, or the Threshing Day and Antique Tractor Display see how steam threshing works. Visit the food stand at any time of the year for grilled foods like hamburgers, hot dogs, and polish sausages with sauerkraut.

Talledge says, "We'll gladly open up for anybody at any time," so set your appointment now! Visit www.heritageacresmn.org to see photos, a complete calendar of events, and all that beautiful Heritage Acres has to offer.

## LOCAL AREA EVENTS

#### **JANUARY**

Winter Crazy Days | Jackson

#### **FEBRUARY**

Lions Club Valentine's Dance | Windom

#### MARCH

Farm & Home Show | Jackson

#### **APRIL**

Ceylon Community Day
Easter Egg Hunt | Jackson

#### **MAY**

City-Wide Garage Sales | Jackson

#### **JUNE**

Interlaken Heritage Days | Fairmont Wood Duck Festival | Fulda Jeffers Outlaw Days SummerFest | Lakefield Mountain Lake Pow Wow Sherburn Holiday Festival Westbrook Fun Days Riverfest | Windom

#### JULY

Jackson County Fair | Jackson Rhythm of the River | Jackson Pork Chop Open | Lakefield Days of '87 Celebration | Slayton Okabena Fourth Trimont Chocolate Festival

#### JULY, CONTD.

Truman Days Crazy Days | Windom

#### **AUGUST**

Martin County Fair | Fairmont Corn Cob Open Golf Event | Jackson Jackson Speedway Nationals Murray County Fair | Slayton Prairie Day Parade | Slayton Cottonwood County Fair | Windom

#### **SEPTEMBER**

Autumn Boutique | Slayton Utschtallung | Windom

#### **OCTOBER**

Pumpkin Fest | Shetek Fall Fantasy Festival | Slayton

#### **NOVEMBER**

Holiday Fest | Lakefield

#### **DECEMBER**

Holiday Fest Parade & Fireworks | Jackson Santa Claus Day | Jeffers Holly Holidays | Windom

\*For more information on events throughout Cottonwood, Martin, Murray and Jackson Counties, visit: www.exploreminnesota.com

## AREA TRIVIA/FUN FACTS

# Did You Know...?

- Murray County has experienced 23 tornadoes, including the only F-5 tornadoes recorded in Minnesota history. F-5 is the highest intensity that tornadoes can reach on the Fujita Scale, with winds traveling at speeds of over 261 miles per hour.
- Ceylon is said to be named after a box of Ceylon tea.
- The city of Welcome is named after a British homesteader who immigrated after the Civil War.
- Trimont is a fusion of what used to be two towns: Triumph and Monterey. The railroads that separated the towns have since dissolved, leaving two Main Street business districts only half a mile apart.
- A wave of Irish immigrants came to Currie as a result of the famine of 1840's. They founded several organizations to attract more Irish and spread the Catholic religion in the United States. A number of Europeans from other countries settled in Currie as well.
- Fulda is the "Home of the Wood Duck" and has an annual Wood Duck Festival. It also has a Civil War cannon on display.
- Paul Willson, who starred in "Cheers" and "Office Space" and Jay Maynard, known on the internet as Tron-Guy, were born in Fairmont.
- Walter Mondale, vice-president under Jimmy Carter, and Inkpaduta, a Sioux leader who later joined famed Sitting Bull, were from Herring Lake.

## RESIDENTIAL SERVICES

#### **COTTONWOOD COUNTY** Assessor .....(507) 831-2458 A Attorney......831-4839 A Auditor/Treasurer......831-1905 **E** Community Health Services ......831-1987 E Court Administration ......831-4551 E Court Services/Probation ......831-2678 E EMERGENCY.....911 H Emergency Management ......832-8255 P Environmental Services ......831-2060 R Extension Service ......831-4022 S Family Services ......831-1891 V Highway Department .....831-1389 Recorder ......831-1458 Sheriff......831-1376 Veterans Services ......831-5522

#### **MURRAY COUNTY**

Assessor	.(507) 836-6148
Auditor/Treasurer	836-6148
EMERGENCY	911
Emergency Management	836-6148
Environmental Services	836-6148
Extension Service	836-6927
Highway Department	836-6327
Planning & Zoning	836-6148
Recorder	836-6148
Sheriff	836-6168
Veterans Services	836-6148

#### MARTIN COUNTY

MAKIIN COUNTY	
Assessor	(507) 238-3210
Attorney	238-1594
Auditor/Treasurer	238-3211
County Coordinator	238-3126
EMERGENCY	911
Highway Department	235-3347
Human Services	238-4757
Planning & Zoning	238-3242
Probation	238-3215
Recorder	238-3213
Sheriff	238-4481
Veterans Services	238-3220

#### **JACKSON COUNTY**

<u> </u>	
Assessor	.(507) 847-4033
Attorney	847-2852
Auditor/Treasurer	847-2763
Community Health Services	831-1987
County Coordinator	847-4182
Court Services	847-5660
EMERGENCY	911
Environmental Services	847-2240
Family Services	847-4441
Highway Department	847-2525
Recorder	847-2580
Sheriff	847-4420
Veterans Services	847-4774

### OTTONWOOD COUNTY HISTORY



nce occupied by Indians, Cottonwood County was settled in the 1850s. It was named after the nearby Cottonwood River where cottonwood trees thrived. Officially established in 1857, permanent settlement did not begin until after the Dakota Conflict in 1862. As the railroad arrived in 1871, Cottonwood County began to grow, develop and become organized. In 1872 Windom was voted as the County Seat and a small, rented wooden building served as county offices. Agriculture dominated early industry as wheat was a primary crop. Electricity arrived to Cottonwood County in 1938 and the area continued to grow as a farming community. Today Cottonwood County is home to approximately 11,283 residents.

#### **CITIES:**

**BINGHAM LAKE** - pop. 169 COMFREY - pop. 344 **JEFFERS** - *pop.* 362 **MOUNTAIN LAKE** - pop. 1,928 **STORDEN** - pop. 1,928 WESTBROOK - pop. 678 WINDOM (COUNTY SEAT) - pop. 4,197

#### **TOWNSHIPS:**

**AMBOY** - pop. 160 **AMO** - pop. 130 **ANN** - pop. 177 CARSON - pop. 286 **DALE** - pop. 143

#### **TOWNSHIPS CONTD:**

**DELTON** - pop. 137 **GERMANTOWN** - pop. 209 **GREAT BEND** - pop. 289 **HIGHWATER** - pop. 157 LAKESIDE - pop. 236 **MIDWAY** - pop. 268 **MOUNTAIN LAKE** - pop. 414 **ROSE HILL** - pop. 175 **SELMA** - pop. 189 **SOUTHBROOK** - pop. 107 **SPRINGFIELD** - pop. 151 STORDEN - pop. 182 WESTBROOK - pop. 282

\*Populations are approximate

www.LincolnMarketing.us - 5

#### **JEFFERS**

Jeffers was originally home to Indians where petroglyphs can still be viewed. Settled in the late 1800s, Jeffers was named after local landowner George Jeffers. Located in Amboy Township, the community began to grow as the railroad arrived in 1871. Banks, general stores and a school were established, attracting new settlers. Today Jeffers is home to approximately 362 residents.

#### **MOUNTAIN LAKE**


Once home to Indians, Mountain Lake was first settled by William Mason, who named the area Mountain Lake after a large island in the nearby lake. As the railroad arrived, Mountain Lake was platted in 1871. Residents tried to turn the area into a lakeshore resort in the 1890s, but due to heavy construction and farming, Mountain Lake was drained. For over 40 years the lake remained dry until 1937 when a dam was built and the lake restored. Today Mountain Lake is home to approximately 1,928 residents.

#### WINDOM (COUNTY SEAT)

Windom was named after Minnesota Senator and Representative William Windom. By 1866, Windom was home to banks, a church, school and general stores. The community was voted as the county seat in 1872, beating Jeffers. Originally an agricultural center, Windom has developed a diverse economy and has become the transportation hub of Cottonwood County due to its proximity to the railroad, highways and Des Moines River. 2010 marked the 125th anniversary of the Windom Fire Department as residents and visitors celebrate Riverfest, a community festival. Today Windom is home to approximately 4,197 residents.



## MARTIN COUNTY HISTORY



Henry Martin, a Connecticut landowner, Martin County grew as an agricultural community. As the railroad arrived, Martin County continued to grow. Soon banks, schools and a cheese factory were thriving and Fairmont was voted as its county seat. By 1880 there were over 200 residents in Martin County and the area continued to develop and organize with communities establishing near railroads and nearby lakes and rivers. Today Martin County is home to approximately 20,435 residents.

ALBANY — pop. 913

COLETA — pop. 151

DEER GROVE — pop. 47

ERIE — pop. 1,548

FULTON — pop. 3,832

LYNDON — pop. 543

MORRISON (COUNTY SEAT) – pop. 4,303 PROPHETSTOWN – pop. 1,925 ROCK FALLS – pop. 9,307 STERLING – pop. 15,124 TAMPICO – pop. 728 \*Populations are approximate

#### **FAIRMONT (COUNTY SEAT)**

Once home to Indians, Fairmont was first settled by E. Banks Hall and William H. Budd in 1857. The community was named after the nearby lakes and hills and was platted by the Watonwan Land Company. A post office was established by Budd in 1858 and the community continued to grow. Fort Fairmount was built in 1862 to defend against Indians and settlement slowed. As the railroad arrived in 1878, Fairmont began to thrive and the community was voted as the county seat. Today Fairmont is home to approximately 10,221 residents.

#### **SHERBURN**

Once a stagecoach stop, Sherburn was settled in 1878 as railroad lines were built. A post office was built and the community was first known as Lone Cedar. As the railroad station was named Sherburn after Sherburne S. Merrill, railroad general manager, the community was renamed Sherburn. Today Sherburn is home to approximately 1,019 residents.

#### **TRUMAN**

First settled in 1857 along Elm Creek, Truman was platted in 1880. It was named after Truman Whited who surveyed the community. By 1899 a school, general and hardware stores were established and a post office was constructed. Truman was officially incorporated in 1900 and was home to 214 residents. By 1910 a creamery, saloons, grain elevators, photography studio and newspaper were thriving. Today Truman is home to approximately 1,172 residents.

## TEFFERS PETROGLYPHS (CONT. PAGE 10)

Visit the site where Minnesota's recorded history begins. The Jeffers Petroglyphs are colorful rock formations where Native Americans have worshipped and carved stories about their lives for thousands of years.

The quartzite rock that extends for 23 miles across Cottonwood County is more than 1.6 billion years old. The quartzite is multicolored due to iron oxide reactions, with hues of red, purple, lavender, brown, and white.

More than 4,000 carved images – or petroglyphs – of prairie animals, atlatls (throwing sticks), and darts recorded by Native Americans can still be seen today.

Jeffers Petroglyphs are carved into one of the oldest bedrock formations in Minnesota, and may also be the oldest continually used sacred site in the entire world.

#### - COTTONWOOD, MARTIN, MURRAY & JACKSON COUNTY - RESIDENT GUIDE

## MURRAY COUNTY HISTORY



mce home to Indians, settlers began to arrive to Murray County in 1831. A trading post was built by the American Fur Company in 1833 and the area began to grow. Officially organized in 1857, Murray County was named after William Pitt Murray, a local government official. As the railroad arrived, settlement of Slayton and neighboring villages began and in 1889, Slayton was voted as the county seat after a heated battle with nearby Currie. By 1925 local businesses were thriving and the area remained an agricultural community. Today Murray County is home to approximately 8,389 residents.

#### CITIES:

**AVOCA** - pop. 130

CHANDLER - pop. 239

**CURRIE** - *pop.* 198

**DOVRAY** - *pop. 57* 

**FULDA** - *pop.* 1,196

**HADLEY** - *pop. 70* 

**IONA** - pop. 155

**LAKE WILSON** - pop. 232

**SLAYTON (COUNTY SEAT)** - pop. 686

THE LAKES CDP - pop. 619

#### **TOWNSHIPS:**

BELFAST - pop. 186

**BONDIN** - *pop.* 281

CAMERON - pop. 148

CHANARAMBIE - pop. 213

#### **TOWNSHIPS CONTD:**

**DES MOINES RIVER** - pop. 174

**DOVRAY** - pop. 159

ELLSBOROUGH - pop. 190

**FENTON** - *pop.* 200

**HOLLY** - pop. 167

**IONA** - pop. 186

LAKE SARAH - pop. 320

**LEEDS** - *pop. 225* 

LIME LAKE - pop. 212

**LOWVILLE** - pop. 168

**MASON** - *pop.* 263

**MOULTON** - *pop.* 230

**MURRAY** - pop. 191

**SHETEK** - *pop.* 288

SKANDIA - pop. 166

SLAYTON - pop. 310

\* Populations are approximate

www.LincolnMarketing.us - 9

#### **CURRIE**

Currie was first settled by Archibald and Neil Currie in 1872 and the community was named in their honor. The Currie's built a flour mill and businesses soon followed. Development slowed as Currie lost the battle for the county seat. Today Currie is home to approximately 198 residents.

#### **FULDA**

Settled in the 1870s, Fulda was platted in 1879 near Seven Mile Lake. Named after a German town, Fulda began as an agricultural community. By 1881 Fulda was home to over 10 businesses and the community continued to grow. Known as the "Home of the Wood Duck" due to the high amount of migrating wood ducks, Fulda celebrates an annual Wood Duck Festival every June. Today Fulda is home to approximately 1,196 residents.

#### **SLAYTON (COUNTY SEAT)**

Slayton was settled in the 1870s as a train station on the St. Paul Sioux City Railroad. Land was purchased in 1881 by Charles Wesley Slayton, a railroad land agent. The community was named in his honor and Slayton was platted as a village. In 1887 Slayton was incorporated and the area began to grow. Slayton was voted as the county seat and is known as the Hub City of southwestern Minnesota due to its proximity to major highways. Today Slayton is home to approximately 1,835 residents.

## TEFFERS PETROGLYPHS

According to the Minnesota Historical Society:

"To American Indians, rock formations emerging from the earth provide a link between the physical and spiritual worlds. Such places are chosen to record visions, events, stories or maps. . . . The earliest carvings at Jeffers Petroglyphs were created from 7,000 to 9,000 years ago. The most recent were made in the last 150 to 250 years. This long time span makes Jeffers one of, if not the, oldest continuously used sacred sites in the world."

— www.mnhs.org

It is unknown which Native American tribes began the carvings, though we know that from 1650 on, the loway, Otoe, Cheyenne, and Dakota inhabited the area. The Minnesota Historical Society purchased the site in 1966, and historians, archaeologists, and tribe elders continue to explore its history. Explore a beautiful expanse of colorful bedrock and see ancient petroglyphs for yourself at Jeffers Petroglyphs. Walk the trails, take a tour, and enjoy special events like: "Adventures in Nature," "Butterfly Discovery Day," "Early Hunting Tools," "Starry Night, Prairie Night" and "Celebrate the Garden Harvest."

## ACKSON COUNTY HISTORY



riginally home to Indians, Jackson County was officially established in 1857 and named after Henry Jackson, a Minnesota legislature member and St. Paul merchant. In 1864 Fort Belmont was constructed by settlers to defend against Indian uprisings and as a result, settlement of the county was slow. The community of Jackson was voted as the county seat and residents constructed their homes out of prairie sod and local timber. As the railroad arrived, Jackson County began to grow and churches, schools and businesses were thriving. Today Jackson County is home to approximately 10,734 residents.

#### **CITIES:**

ALPHA - pop. 116
HERON LAKE - pop. 733
JACKSON (COUNTY SEAT) - pop. 3,305
LAKEFIELD - pop. 1,614
OKABENA - pop. 169
WILDER - pop. 66

#### **TOWNSHIPS:**

ALBA - pop. 195
BELMONT - pop. 217
CHRISTIANIA - pop. 318
DELAFIELD - pop. 271
DES MOINES - pop. 260
ENTERPRISE - pop. 198

#### **TOWNSHIPS CONTD:**

EWINGTON - pop. 226
HERON LAKE - pop. 384
HUNTER - pop. 249
KIMBALL - pop. 156
LA CROSSE - pop. 176
MIDDLETOWN - pop. 235
PETERSBURG - pop. 259
ROST - pop. 242
ROUND LAKE - pop. 196
SIOUX VALLEY - pop. 261
WEIMER - pop. 163
WEST HERON - pop. 255

\*Populations are approximate

#### **HERON LAKE**

Heron Lake was founded in 1871 as a railroad stop. First settled by John T. Smith and C. H. Carrol, Heron Lake was platted in 1872. General stores, saloons, hotels, specialty shops, a lumberyard, warehouse and photograph gallery were established and the community began to grow. By 1875 Heron Lake's population reached almost 100. Heron Lake was the first community in Jackson County to have a hospital in 1903. Brick laying and agriculture dominated early industry and the population grew dramatically to 803 in 1910. Today Heron Lake is home to approximately 733 residents.

#### **JACKSON (COUNTY SEAT)**

The first settlers to arrive to Jackson were Indiana natives William, George and Charles Wood in 1856. A trading post was built and the community was originally named Springfield due to the nearby streams and river. An Indian uprising in 1857 left the area deserted and until a fort was built in 1865 and Jackson was voted the county seat. Jackson began to grow, develop and thrive as the railroad arrived. Today Jackson is home to approximately 3,305 residents.

#### **LAKEFIELD**

Once home to Indians, Lakefield was settled in the late 1850s. It began as an agricultural community and as the railroad arrived, Lakefield began to grow and develop. By 1900, banks, general stores, grain elevator and a school were established. The community celebrates the annual SummerFest each Father's Day. Today Lakefield is home to approximately 1,164 residents.



## PARKS & RECREATION

#### COTTONWOOD COUNTY

#### TALCOT LAKE PARK

State Hwy. 62 | Dundee | (507) 468-2788 Located on 40 acres, Talcot Lake Park features a campground, picnic shelter with grills, swimming beach with beach house, playground equipment and a sand volleyball court.

## MARTIN COUNTY BRIGHT LAKE PARK

Bright Lake Rd. | Ceylon | (507) 236-4693 Located on 60 acres near Bright Lake, Bright Lake Park features a campground, fishing dock, picnic shelters with grills and hiking trails.

#### **CEDAR-HANSON PARK**

Rte. 26 | Trimont | (507) 236-4693 Located on 80 acres near Cedar Lake, Cedar-Hanson Park features a campground, boat launch, fishing dock, picnic shelters with grills, swimming beach, sand volleyball court, softball field and hiking trails.

#### **KLESSIG PARK**

570th Ave. | Fairmont | (507) 236-4693 Located on 10 acres near lowa Lake, Klessig Park features a boat launch, fishing dock, picnic areas and a swimming beach.

#### PERCH LAKE PARK

200th Ave. | Truman | (507) 236-4693 Located on 30 acres near Perch Lake, Perch Lake Park features a campground, boat launch, fishing dock, picnic shelters with grills, swimming beach, playground equipment, basketball court and hiking trails

#### **TIMBERLANE PARK**

Cottonwood Rd. | Fairmont | (507) 236-4693 Located on 50 acres near South Silver Lake, Timberlane Park features a boat launch, fishing dock, picnic areas and hiking trails.

#### **WOLTER PARK**

Co. Hwy. 12 | Fairmont | (507) 236-4693 Located near East Chain Lake, Wolter Park features a boat launch, fishing dock, picnic areas and a swimming beach.



## PARKS & RECREATION

#### **MURRAY COUNTY**

#### **CORABELLE PARK**

Co. Rd. 1 | Fulda | (507) 836-6148 Located near Corabelle Lake, Corabelle Park features a boat launch, fishing dock and a picnic shelter.

#### **END-O-LINE RAILROAD PARK**

Mill St. N | Currie | (507) 763-3708 End-O-Line Railroad Park features a picnic area, playground equipment and a railroad museum.

#### **FORMAN ACRES**

Co. Rd. 37 | Currie | (507) 836-6148 Located near Lake Shetek, Forman Acres features a boat launch, fishing dock and picnic areas.

#### **LAKE SARAH EAST**

US Hwy. 59 | Garvin | (507) 836-6148 Located near Lake Sarah, Lake Sarah East features a boat launch, picnic shelter and playground equipment.

#### **LAKE SARAH WEST**

Co. Rd. 30 | Garvin | (507) 836-6148 Located on 10 acres near Lake Sarah, Lake Sarah West features a campground, boat launch, fishing dock, picnic shelters, swimming beach with beach house, playground equipment and a sand volleyball court.

#### LIME LAKE PARK

Co. Rd. 6 | Avoca | (507) 836-6148 Located on 4 acres near Lime Lake, Lime Lake Park features a campground, boat launch, fishing dock, picnic shelter and dam.

#### MARSH'S LANDING

Valhalla Dr. | Slayton | (507) 836-6148 Located on Valhalla Island near Lake Shetek, Marsh's Landing features a boat launch, handicapped accessible fishing dock and a picnic shelter.

#### **SEVEN MILE LAKE PARK**

Lafayette Ave. S | Fulda | (507) 836-6148 Located on 10 acres near Fulda First Lake, Seven Mile Lake Park features a campground, boat launch, fishing dock, swimming beach, picnic shelters, playground equipment and a ball field.

#### **SWENSON PARK**

MN Hwy. 91 | Currie | (507) 386-0001 Located on 10 acres near Current Lake, Swenson Park features a campground, boat launch, fishing dock, picnic shelters, playground equipment and a ball field.

#### **JACKSON COUNTY**

#### ANDERSON PARK

Co. Hwy. 4 | Jackson | (507) 847-2240 Located on 25 acres near Pearl Lake, Anderson Park features a campground, boat launch, fishing dock, picnic shelter with grills, playground equipment and an observation tower.

#### **BELMONT PARK**

Co. Hwy. 4 | Jackson | (507) 847-2240 Located on 80 acres near the Des Moines River, Belmont Park features a campground, canoe access, picnic tables with grills, hiking trails and a log shelter house.

#### **BROWN PARK**

Co. Hwy. 4 | Jackson | (507) 847-2240 Located on 15 acres near Pearl and Loon Lakes, Brown Park features a campground, picnic shelter with grills, playground equipment and hiking trails.

#### **COMMUNITY POINT**

Co. Rd. 20 | Lakefield | (507) 847-2240 Located on 5 acres near South Heron Lake, Community Point features a picnic shelter with grills and playground equipment.

#### **OBIE KNUTSON PARK**

Co. Rd. 43 | Windom | (507) 847-2240 Located near Fish Lake, Obie Knutson Park features a picnic shelter and playground equipment.

#### ROBERTSON PARK

Co. Rd. 75 | Jackson | (507) 847-2240 Located on 46 acres near Loon Lake, Robertson Park features a campground, boat launch, fishing dock, picnic shelter with grills, playground equipment and an observation tower.

#### **SANDY POINT PARK**

Co. Hwy. 4 | Jackson | (507) 847-2240 Located near Loon Lake, Sandy Point Park features a campground, boat launch, fishing dock, picnic area with grills, playground equipment and a sand volleyball court.

#### **SPARKS PARK**

Co. Hwy. 86 | Lakefield | (507) 662-5064 Located on 40 acres, Sparks Park is the home base for the Prairie Ecology Bus Center, a mobile scientific laboratory. Visitors can enjoy nature classes, programs and workshops.



## LOCAL ATTRACTIONS

## COTTONWOOD COUNTY HISTORICAL MUSEUM

812 4th Ave. | Windom | (507) 831-1134

#### **END-O-LINE RAILROAD PARK & MUSEUM**

N Mill St. | Currie | (507) 763-3708

#### **FAIRMONT AQUATIC PARK**

S Prairie Ave. | Fairmont | (507) 238-9292

#### **FAIRMONT RACEWAY**

1300 N Bixby Rd. | Fairmont | (507) 325-6996

#### **FORT BELMONT**

Hwy. 71 | Jackson | (507) 847-3867

#### **FOX LAKE GOLF CLUB**

E Park Dr. | Sherburn | (507) 764-8381

#### **HERITAGE VILLAGE MUSEUM**

3rd Ave. | Mountain Lake | (507) 427-2023

#### **HISTORIC STATE THEATRE**

2nd St. | Jackson | (507) 847-4360

#### INTERLAKEN GOLF CLUB

R.R. 2 | Fairmont | (507) 238-1693

#### **JACKSON COUNTY HISTORICAL SOCIETY**

Hwy. 86 | Lakefield | (507) 662-5505

#### JACKSON GOLF CLUB

Hwy. 71 | Jackson | (507) 847-2660

#### **JACKSON SPEEDWAY**

550th Ave. | Jackson | (507) 841-1957

#### **LOON LAKE PUBLIC GOLF COURSE**

490th Ave. | Jackson | (507) 847-4036

#### MARTIN COUNTY HISTORICAL SOCIETY

304 Blue Earth Ave. | Fairmont | (507) 235-5178

#### MOUNTAIN LAKE GOLF COURSE

Lakeshore Dr. | Mountain Lake | (507) 427-3869

#### **MURRAY COUNTY HISTORICAL MUSEUM**

29th St. | Slayton | (507) 836-6533

#### PRAIRIE ARTS DINNER THEATRE

1012 5th Ave. | Windom | (507) 831-2752

#### **ROLLING GREEN FAIRWAYS**

190th Ave. | Fairmont | (507) 235-9533

#### **ROLLING HILLS GOLF**

Rte. 2 | Westbrook | (507) 274-5166

#### **ROSE LAKE GOLF CLUB**

R.R. 2 | Fairmont | (507) 235-5274

#### **SLAYTON COUNTRY CLUB**

Rte. 2 | Slayton | (507) 836-8154

#### **TOWN & COUNTRY GOLF COURSE**

Hwy. 59 | Fulda | (507) 425-3328

#### WINDOM COUNTRY CLUB

Co. Rd. 13 | Windom | (507) 831-3489

## NR LICENSE CENTERS

You can purchase hunting and fishing licenses, cross-country ski passes and snowmobile trail stickers through the Electronic License System.

Online: www.dnr.state.mn.us, Toll-Free: 1 (888) 665-4236 or visit one of the ELS agents available throughout Cottonwood, Martin, Murray & Jackson Counties:

## BINGHAM LAKE COUNTRYPRIDE SERVICES CO-OP

144 9th St. | Bingham Lake | (507) 831-2580

#### CURRIE RUPPERT OIL COMPANY

2001 Hwy. 30 | Currie | (507) 763-3778

#### TRAILS EDGE GENERAL STORE

3 State Park Rd. | Currie | (507) 763-3322

## FAIRMONT HALL LAKE CABINS, BAIT & TACKLE

1547 Albion Ave. | Fairmont | (507) 235-5225

#### **HYVEE FOOD STORE #1183**

907 S State St. | Fairmont | (507) 238-4323

#### MARTIN COUNTY LICENSE BUREAU

204 Lake Ave. #207 | Fairmont | (507) 235-3335

#### **WALMART SUPERCENTER #3806**

1250 Goemann Rd. | Fairmont | (507) 235-2500

Continued on Page 20



## $\mathcal{B}_{\mathsf{OATING}}$ Safety

## Operating Watercraft

FOLLOW THESE GUIDELINES TO HELP PREVENT AND PREPARE FOR CAPSIZING, SWAMPING, OR SOMEONE FALLING OVERBOARD.

MAKE SURE THAT YOU AND YOUR PASSENGERS ARE WEARING LIFEJACKETS WHILE THE BOAT IS MOVING. • ATTACH THE IGNITION SAFETY
LANYARD TO YOUR WRIST, CLOTHES, OR LIFE JACKET. • DON'T ALLOW
ANYONE TO SIT ON THE GUN WALE, BOW, SEAT BACKS, MOTOR COVER,
OR AREAS NOT DESIGNED FOR SEATING. ALSO, DON'T LET ANYONE SIT
ON PEDESTAL SEATS WHEN CRAFT IS NOT IN IDLE. • DON'T OVERLOAD
YOUR BOAT. BALANCE THE LOAD OF PASSENGERS AND GEAR STORED
ON-BOARD. • KEEP YOUR CENTER OF GRAVITY LOW BY NOT ALLOWING
PEOPLE TO STAND UP OR MOVE AROUND WHILE CRAFT IS IN MOTION. • IN SMALL BOATS, DON'T ALLOW ANYONE TO LEAN BEYOND THE
GUNWALE. • TURN BOAT AT SLOW RATES OF SPEED. • SECURE THE
ANCHOR LINE TO THE BOW, NEVER TO THE STERN. • DON'T RISK OPERATING WATER CRAFT IN ROUGH CONDITIONS OR BAD WEATHER.

## Who May Operate a Motorboat

(OTHER THAN A PERSONAL WATERCRAFT)

- · For engines 25 horsepower or less:
- THOSE UNDER AGE 12 MAY OPERATE WITHOUT RESTRICTIONS.
- For engines over 25 horsepower through 75 horsepower:
- Those under age 12 must have someone 21 years of age or older on board within reach of the controls. -
- For engines over 75 horsepower:
- No CHILDREN UNDER AGE 12 MAY OPERATE, EVEN WITH AN ADULT
- OTHER RESTRICTIONS APPLY TO BOAT OPERATORS 12 TO 17 YEARS OLD:
- OPERATORS FROM 12 TO 17 YEARS OF AGE MAY OPERATE ENGINES OF 25 HORSEPOWER OR LOWER WITH NO RESTRICTIONS.
- For engines over 25 horsepower:
- OPERATORS 12 TO 17 YEARS OF AGE MUST HAVE: A WATERCRAFT OPERATOR'S PERMIT, OR SOMEONE AGE 21 YEARS OR OLDER OLD ON BOARD WITHIN REACH OF THE CONTROLS.



## fIII Watercraft.

- MUST HAVE AT LEAST ONE COAST GUARD APPROVED TYPE I, 2, 3 OR 5 FLOTATION DEVICE THAT IS THE PROPER SIZE FOR EACH PERSON ON BOARD OR BEING TOWED.
- ALL DEVICES MUST BE IN GOOD CONDITION AND EASILY ACCESSIBLE.
- CHILDREN UNDER AGE IO MUST WEAR A DEVICE WHEN ON BOARD A BOAT THAT IS UNDERWAY UNLESS:
- IN AN ENCLOSED CABIN OR BELOW DECK OR ON AN ANCHORED BOAT THAT IS BEING USED FOR SWIMMING OR DIVING OR PASSENGER CRAFT WITH A LICENSED CAPTAIN.
- ALONG WITH THE ABOVE AT LEAST ONE APPROVED TYPE 4 MUST BE ON BOARD BOATS IG FT. OR LONGER (EXCEPT CANOES AND KAYAKS) AND IMMEDIATELY AVAILABLE.
- A COAST GUARD APPROVED TYPE 5 DEVICE MAY BE SUBSTITUTED FOR ANY OTHER COAST GUARD APPROVED DEVICE IF IT MEETS THE SAME REQUIREMENTS AND IS NOTED ON THE LABEL.
- Anyone riding a jet ski or other Personal Water Craft must wear an approved -non inflating flotation device, as well as anyone being towed by a water craft.

## NR LICENSE CENTERS

#### <u>FULDA</u>

RAMERTH HARDWARE, INC.

205 E Front St. | Fulda | (507) 425-2351

#### **JACKSON**

**COAST TRUE VALUE** 

502 2nd St. | Jackson | (507) 847-3200

#### **LAKEFIELD**

HAGE OIL & BOWLERS INN, INC.

501 S Hwy. 86 | Lakefield | (507) 662-6666

**UNITED SUPPLY & TRUE VALUE** 

304 Main St. | Lakefield | (507) 662-5570

#### **LAKE WILSON**

**CENEX CONVENIENCE STORE** 

587 Hwy. 30 | Lake Wilson | (507) 677-2207

**MOUNTAIN LAKE** 

**CASEY'S GENERAL STORE #2571** 

401 3rd Ave. | Mountain Lake | (507) 427-2535

<u>ORMSBY</u>

DARRYL'S BODY SHOP

113 1st Ave. | Ormsby | (507) 736-4131

**SLAYTON** 

**BOMGAARS SUPPLY, INC.** 

1985 Hwy. 59 | Slayton | (507) 836-8553

**CARLSON CORNER** 

11 Valhalla Rd. | Slayton | (507) 763-3757

**SLAYTON, CONTD.** 

**MURRAY COUNTY AUDITOR** 

2500 28th St. | Slayton | (507) 836-6148

**PETE'S CORNER** 

1554 Hwy. 59 | Slayton | (507) 836-6279

**TRUMAN** 

**AARDVARKS BAR & GRILL** 

209 E 5th Ave. | Truman | (507) 776-3147

**WELCOME** 

**MORRIS BAIT** 

210 Van Amber | Welcome | (507) 728-8330

**WELCOME HARDWARE** 

109 Dugan St. N | Welcome | (507) 728-8330

**WESTBROOK** 

**EXPRESS WAY WESTBROOK** 

102 S 1st Ave. | Westbrook | (507) 274-5300

**WINDOM** 

**FREEDOM VALU CENTER #37** 

712 2nd Ave. | Windom | (507) 831-9942

**JOHNSON HARDWARE** 

858 4th Ave. | Windom | (507) 831-2733

**RUNNINGS FARM & FLEET #07** 

2420 Hwy. 60 E | Windom | (507) 831-2010

### ORNADO SAFETY

Precautions

- · Know where you can take shelter in seconds.
- Have a place, everyone knows, to go to after the storm has passed.
- FLYING DEBRIS IS THE BIGGEST DANGER DURING A TORNADO. YOUR SHELTER SPACE SHOULD HAVE MATTRESSES OR THICK BLANKETS AROUND, TO PROTECT YOURSELVES.
- DO NOT OPEN YOUR WINDOWS TO TRY & "EQUALIZE THE PRESSURE." THIS ONLY MAKES IT EASIER FOR DEBRIS TO INJURE YOU.
- ALSO, STAY AWAY FROM WINDOWS!

## hings to Look and Listen For:

- Constant rotation of the clouds base.
- Flying/Rotating Debris under the cloud.
   Tornados Don't Always have a visible funnel.
- Heavy Rain or Hail followed by either by Erie Calm in the storm or Rapid wind changes & shifts.
- LISTEN FOR LOUD, CONTINUOUS RUMBLING WITH NO BREAKS IN IT LIKE THUNDER.

itning Distance Tracker

You can figure out how far away the lightning is from you like this... Count the seconds inbetween the flash of lightning & the crack of thunder. Divide the number of seconds by 5 & you have your distance in miles.

SECONDS 5 SECONDS 20 SECONDS 60 SECONDS
MILES 1.08 MILES 4.35 MILES 13.06 MILES

Do Topen Your Windows!

20 - Cottonwood, Martin, Murray & Jackson County - Resident Guide

## INNESOTA VIKINGS

WK	DATE	OPPONENT	TIME STATION
1	Sun, Sep 8	@ Lions	12:00 PM FOX
2	Sun, Sep 15	@ Bears	12:00 PM FOX
3	Sun, Sep 22	Browns	12:00 PM CBS
4	Sun, Sep 29	Steelers	12:00 PM CBS
5	ВУЕ		
6	Sun, Oct 13	Panthers	12:00 PM FOX
7	Mon, Oct 21	@ Giants	7:40 PM ESPN
8	Sun, Oct 27	Packers	7:30 PM NBC
9	Sun, Nov 3	@ Cowboys	12:00 PM FOX
10	Thu, Nov 7	Redskins	7:25 PM NFL
11	Sun, Nov 17	@ Seahawks	3:25 PM FOX
12	Sun, Nov 24	@ Packers	12:00 PM FOX
13	Sun, Dec 1	Bears	12:00 PM FOX
14	Sun, Dec 8	@ Ravens	12:00 PM FOX
15	Sun, Dec 15	Eagles	12:00 PM FOX
16	Sun, Dec 22	@ Bengals	12:00 PM FOX
17	Sun, Dec 29	Lions	12:00 PM FOX

\*Dates and start times are subject to change.

## Jeffers Dray Line, Inc.

Gravel • Sand • Rock • Fill • Black Dirt

Chad A. Anderson, Owner Installation & Repair of Septic Systems Water & Sewer Lines

Drainage Tile & Culverts
Directional Boring

Excavation of all types:
Foundations
Landscaping
Structural Demolition



Call 507-628-4651 • Jeffers • Cell: 507-830-0197



Committed to being your Dealer of Choice!

TRI-COUNTY IMPLEMENT St. James, MN | Pht (507) 375-3144 TRI-COUNTY IMPLEMENT Jackson, MN | Pht (507) 847-5832 MARTIN COUNTY IMPLEMENT Truman, MN | Pht (507) 776-2551 NOBLES COUNTY IMPLEMENT
Worthington, MN | Ph: (507) 372-5080
ROCK COUNTY IMPLEMENT
Luverne, MN | Ph: (507) 283-4430
EDGERTON IMPLEMENT
Edgerton, MN | Ph: (507) 442-4951

PIPESTONE COUNTY IMPLEMENT Pipestone, MN | Ph: (507) 825-4203 LYON COUNTY IMPLEMENT

Tracy, MN | Ph: (507) 629-4740 MURRAY COUNTY IMPLEMENT Slayton, MN | Ph: (507) 836-8951

Visit our Website! www.deerequipment.com

## HUNTING SEASONS

For general information on firearm safety training call: 1 (888) 646-6367 or (651) 296-6157.

Contact the MN DNR for specific zone areas:

Online: www.dnr.state.mn.us, Toll Free: 1 (888) 665-4236.

You can purchase hunting and fishing licenses by phone: 1 (888) 665-4236.

#### HUNTING

**RABBIT & SQUIRREL** 09/14/13 - 02/28/14

#### **GRAY & RED FOX, BADGER, OPOSSUM & RACCOON**

(North) 10/19/13 - 03/13/14 (South) 10/19/13 - 03/15/14

#### GOOSE

(Early Canada Goose) 09/01/13 - 09/20/13

#### CROW

03/01/13 - 03/31/13; 07/15/13 - 10/15/13

#### **BEAR**

09/01/13 - 10/13/13

#### **MOURNING DOVE**

09/01/13 - 10/30/13

#### **SNIPE & RAIL**

09/01/13 - 11/04/13

#### DEER

(Archery) 09/14/13 - 12/31/13 (Youth) 10/17/13 - 10/20/13 (Camp Ripley Archery) 10/17/13 - 10/18/13 (Firearm 2A & 3A) 11/09/13 - 11/17/13 (Firearm 1A) 11/09/13 - 11/24/13 (Firearm 3B) 11/23/13 - 12/01/13 (Muzzleloader) 11/30/13 - 12/15/13

#### SHARPTAILED GROUSE

09/14/13 - 11/30/13

#### **HUNTING, CONTD.**

**GROUSE & GRAY PARTRIDGE** 

09/14/13 - 01/01/14

#### MOOSE

(Northeast Zone) 09/28/13 - 10/13/13

#### **TURKEY**

09/28/13 - 10/27/13

#### **PHEASANT**

10/12/13 - 01/01/14

#### PRAIRIE CHICKEN

10/19/13 - 10/23/13

#### **FISHER & PINE MARTEN**

11/30/13 - 12/05/13

#### **FURBEARER TRAPPING**

#### **BEAVER**

(North) 10/26/13 - 04/30/14 (South) 11/02/13 - 04/30/14

#### MINK & MUSKRAT

(North) 10/26/13 - 02/28/14 (South) 11/02/13-02/28/14

#### **OTTER**

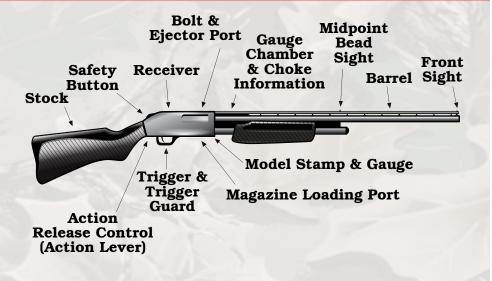
(North Zone) 10/26/13 - 01/05/14 (South Zone) 11/02/13 - 01/05/14

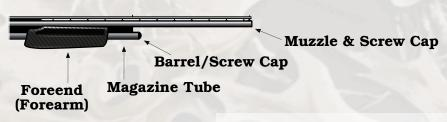
#### **BOBCAT**

11/30/13 - 12/05/13

\*Contact www.dnr.state.mn.us for more information

## JUNTING SAFETY





All hunters should consider taking an advanced hunter education class to learn the latest hunting techniques along with tips on coming home alive.

Here are 5 Suggestions for a safe and successful hunting experience:

- Get a detailed map of the area you are hunting, review it before you leave, and carry it with you in • the field.
- **L** Carry a compass and know how to use it. Decide ahead of time the direction to head for if you get
- O lost or disoriented.
- Weather can change quickly, so hunters should carry a simple survival kit and be prepared for an unexpected overnight stay in the field. The survival kit should contain a rope, a knife, water, waterproof matches, an emergency shelter, and first aid sup-
- 4. If you are on the water, make sure to wear a personal flotation device (life preserver).
- **J.** Know your hunting partners' physical and emotional limitations, as well as your own, and don't push your partners or yourself beyond those limits.

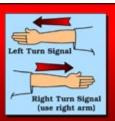
www.LincolnMarketing.us - 25

## Recreational Safety

**Bicycle Hand Signals** 







## Snowmobile Hand Signals

Communication is an essential part of safe riding. Hand signals are a practical way to communicate between other riders and traffic.

Be sure to give easy to see and clear hand signals when snowmobiling. Hand signals should never be subtle, but always deliberate.

















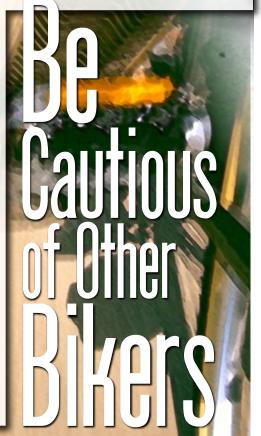


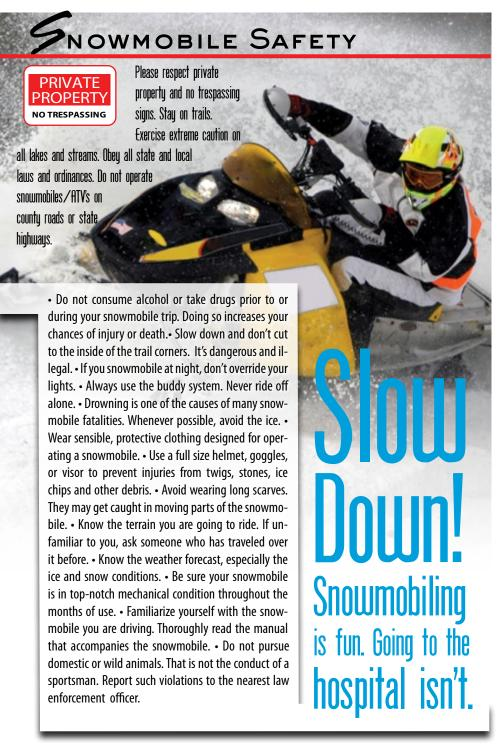


• Always wear a properly fitting bike helmet as most serious injuries are to the head. • Be sure your handlebars, seat and wheels fit snugly. • Keep your bike in good shape by checking and oiling your chain, making sure your brakes work properly and maintaining your tire pressure. • Always ride with both hands on the handlebars except when doing turn signals. • When leaving a driveway, curb or alleyway always stop and check for traffic in both directions. • Cross only at intersections. • Use the crosswalk to walk your bike across busy intersections and follow the traffic signals. • Never ride against traffic. Travel in the same direction as the cars. • Whenever you can, use bike routes and avoid busy streets. • Don't ride near parked cars as doors can open and cause accidents. • Obey all traffic signs and traffic lights. • When biking with friends, ride in a single file. • Always pass other bikers or pedestrians on the left and say "On your left!" to make your presence known.

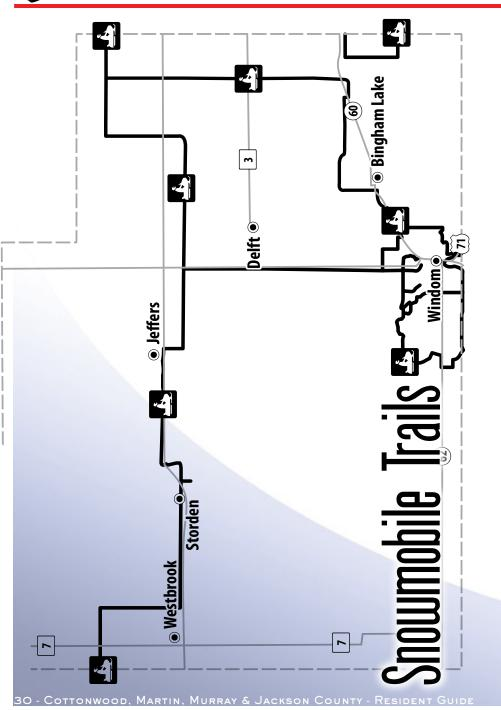
other bikers or pedestrians on the left and say "On your left!" to make your presence known.

• Always use bicycle hand signals to alert traffic of your changing direction.

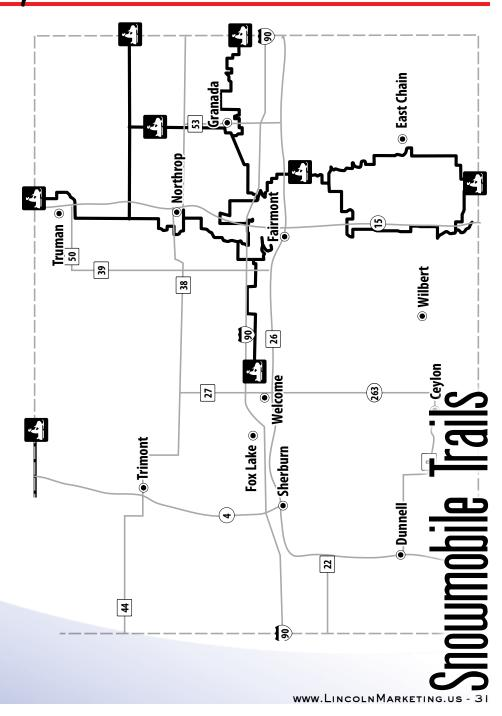


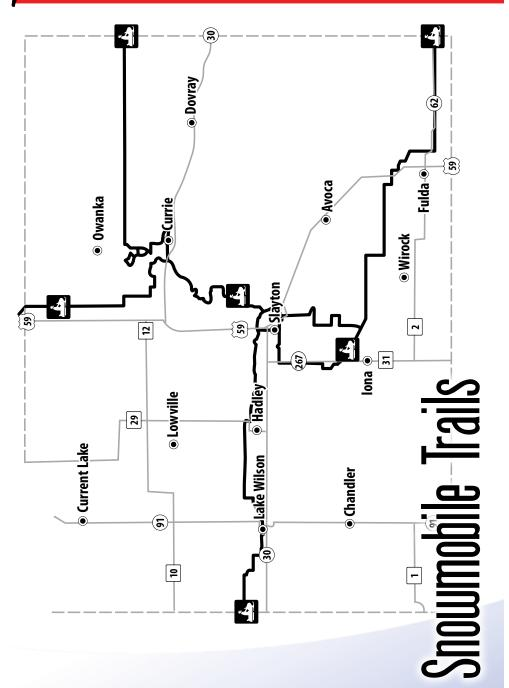


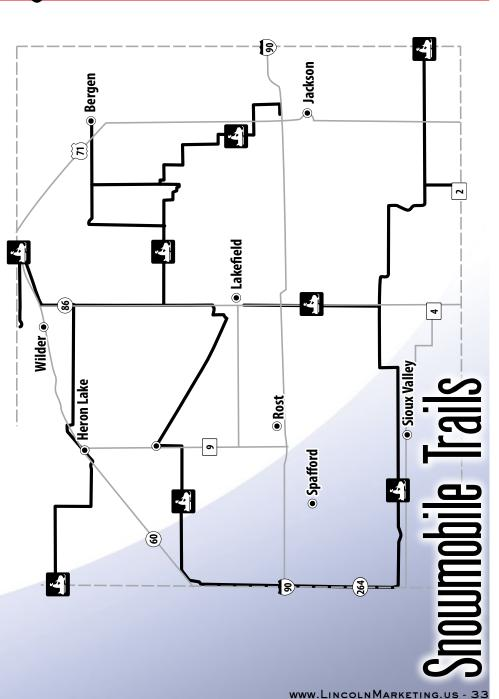
## COTTONWOOD COUNTY



## MARTIN COUNTY







## **D&K TRANSPORTATION**

## **Long & Short Hauling of Grain Grain Vac Available**

PO Box 422 Ocheyedan

712-758-3603

**Cell Phone** 

712-330-1090



## PORTFISHING REGULATIONS

#### **BOWFISHING**

05/01/13 - 02/23/14

#### **WALLEYE, SAUGER & NORTHERN PIKE**

05/11/13 - 02/23/14

#### LARGEMOUTH BASS\*

05/11/13 - 02/23/14

#### SMALLMOUTH BASS\*

(Catch & Release)09/09/13 - 02/23/14

#### **LAKE TROUT\***

(Outside BWCA) 01/12/13 - 03/31/13 05/11/13 - 09/30/14

#### STREAM TROUT\*

(Southeast) 01/01/13 - 03/31/13

(Catch & Release) Spring: 04/01/13 - 04/12/13

Summer: 05/11/13 - 10/31/13 Fall: 09/15/13 - 09/30/13 (All Lakes) 05/11/13 - 10/31/13

#### Muskie

06/01/13 - 12/01/13

#### Take-a-kid fishing weekend

06/07/13 - 06/09/13

\*Contact the MN DNR for specific zone information by calling: 1 (888) 646-6367.

## COMMON FISH SPECIES



## X caliber Gunsmithing

Gunsmithing, Retail, Trade, New and Used Large assortment of Knives and Hunting equipment



Phone/Fax 507-423-6562 and 507-423-6563

235 E. 4th St. S. Cottonwood

(on the east side along Hwy 23)

Located on the South end of the Cottonwood Industrial Park

www.xcalibergunsmithing.us Email: brent@xcalibergunsmithing.com